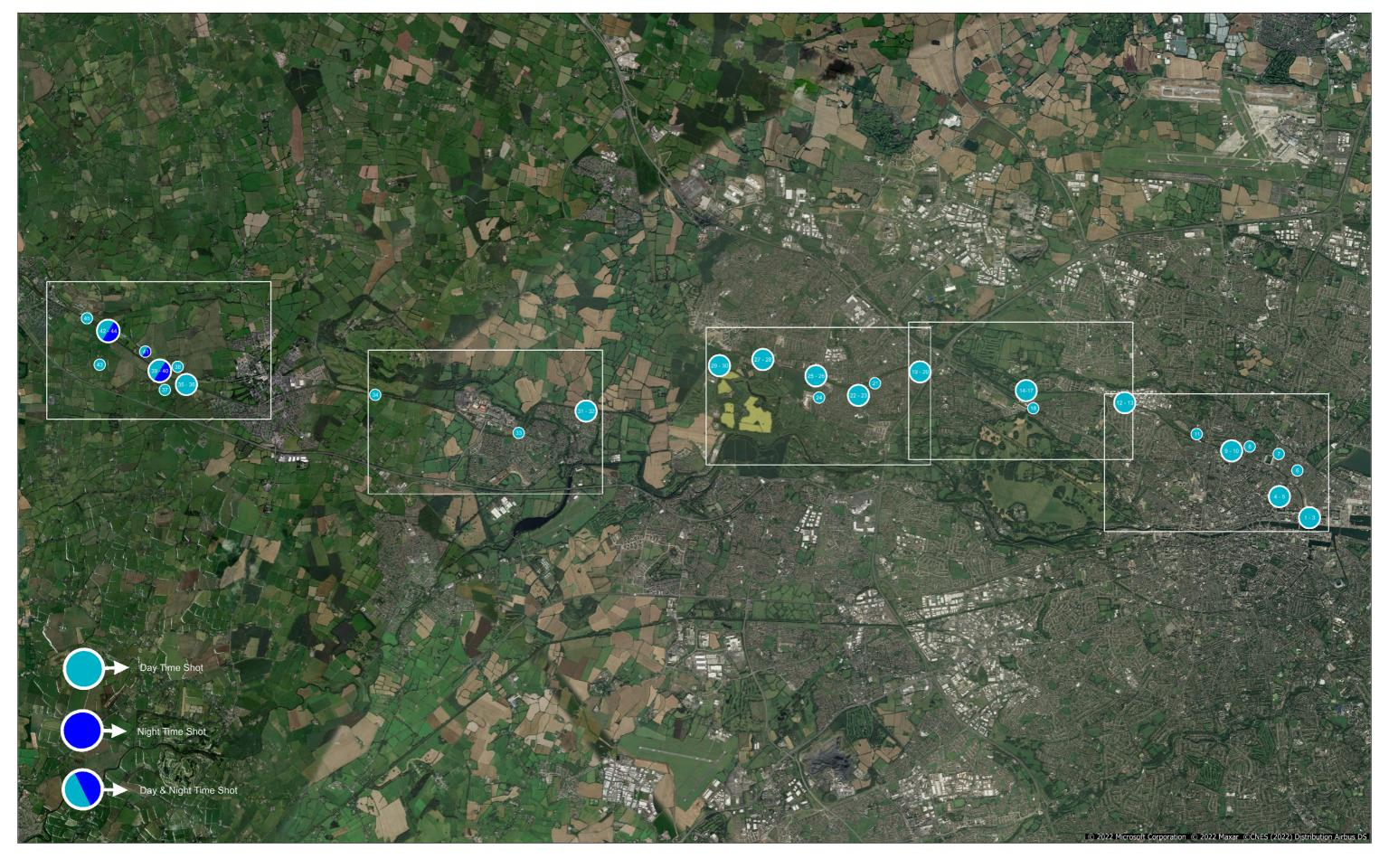
View Location Maps



						Client
/01	21 June 2022	Planning issue	KM	BP		
REV	DATE	DESCRIPTION	PRODUCED BY	REVIEWED BY	APPROVED BY	
@ Iniah	D-11 (2024) This de	and the second s				Canault

Consultant



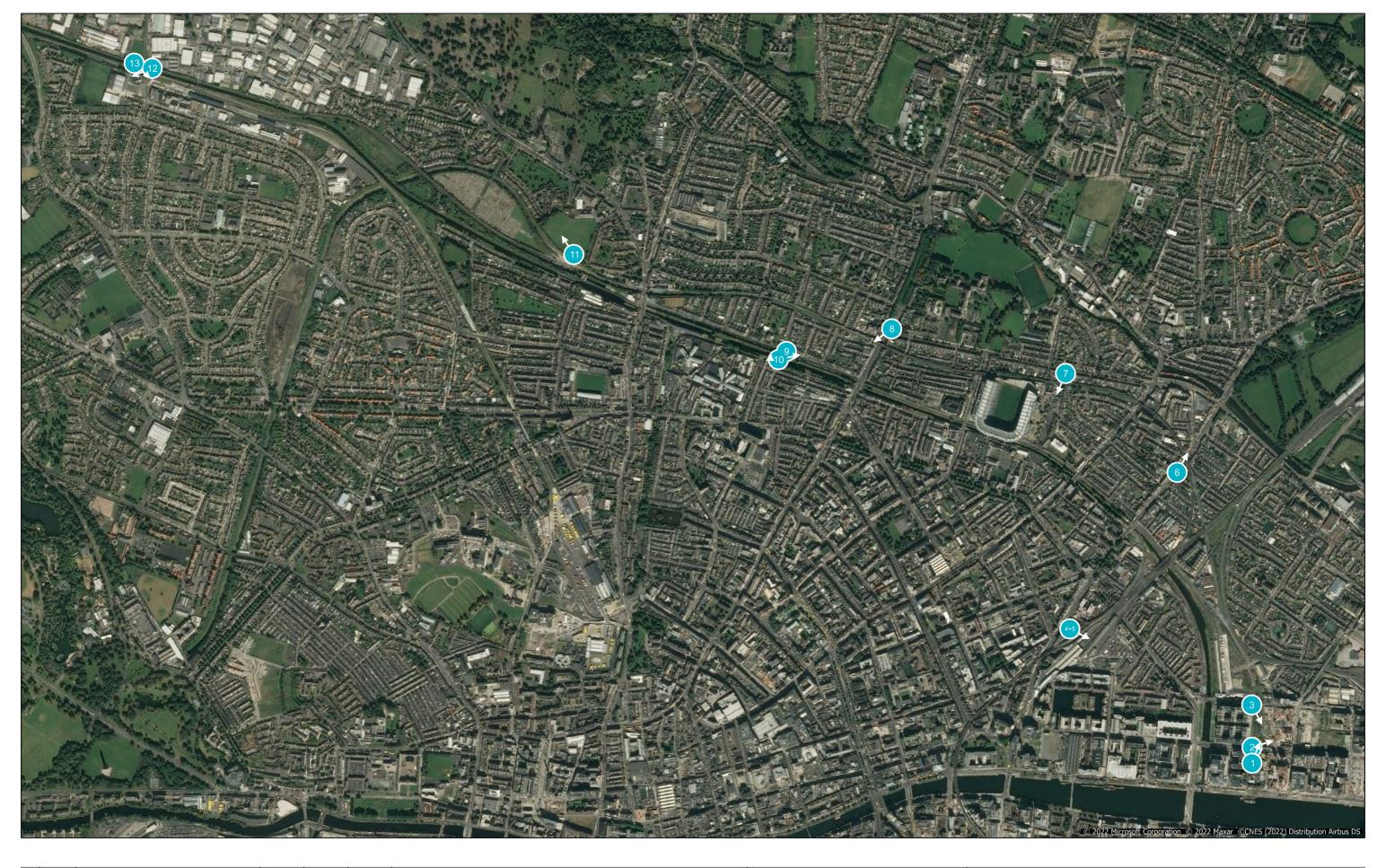








Drawing Title View Location Map										
Scale:	Drawing Numbe	r Project MAY	Originator MDC	Discipline LAN	Location ROUT	Type DR	Role	Numl 15501		Phase D
N/A	Date: June 2022	Job No: P/101086	Status:		ed & Accepte	d	Rev: V0	11	Sheet	: 1 of 104



V01	21 June 2022	Planning issue	KM	BP	
REV	DATE	DESCRIPTION	PRODUCED BY	REVIEWED BY	APPROVED BY
© Irish	Rail (2021). This dr	awing is confidential and the copyright in it is owned by Irish Rail. This drawing must not be either lo	aned,		

Client

Consultant





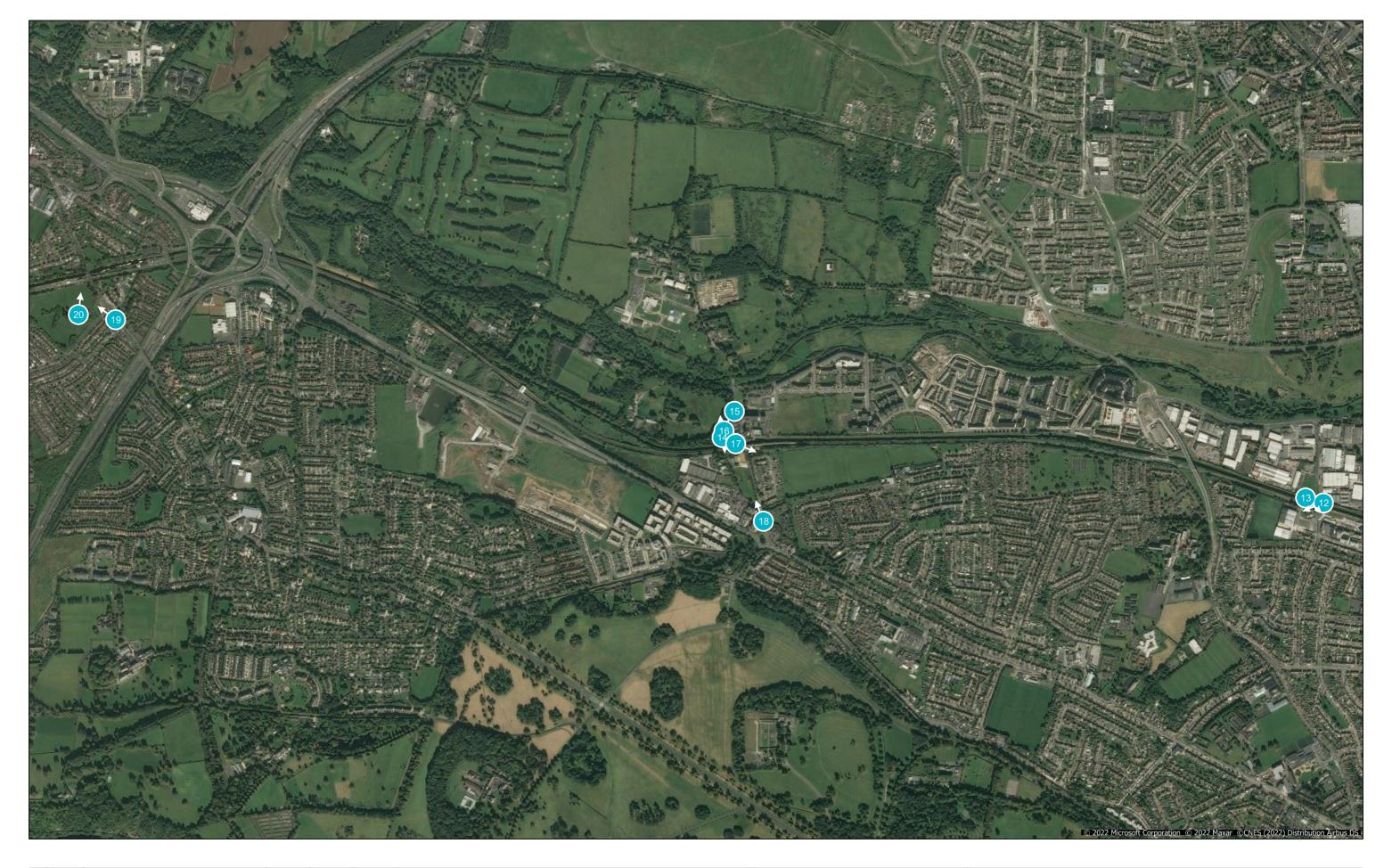


Drawing Title								
View Location Map (A)								
Scale:	Drawing Numbe	r Project	Originator	Discipline	Location	Тур	e	Ro
A1/A		MAY	MDC	LAN	ROUT	DF	2	Į
N/A	Date:	lob No:	Ctotus					T









/01	21 June 2022	Planning issue	KM	BP								
REV	DATE	DESCRIPTION	PRODUCED BY	REVIEWED BY	APPROVED BY							
	© Irish Rail (2021). This drawing is confidential and the copyright in it is owned by Irish Rail. This drawing must not be either loaned,											

Client

Consultant









Drawing Title View Location Map (B)

ed in whole or in pair or used for any purpose without the prior permission of Irish Rail.

Government of Irish Rail.

Government of Irish Rail.

All OS, data used for plans are printed under Copyright Ordina

erial Data or OSI Lidar Data) & Survey No. 2021/05I, NIMA_180 (OSI Vector Data),

derial Data or OSI Lidar Data) & Survey No. 2021/05I, NIMA_180 (OSI Vector Data),

derial Data of Control of Cont









			_						
						Client			
V01	21 June 2022	Planning issue	KM	BP					
REV	DATE	DESCRIPTION	PRODUCED BY	REVIEWED BY	APPROVED BY				
© Irish Rail (2021). This drawing is confidential and the copyright in it is owned by Irish Rail. This drawing must not be either loaned,									








DART+West

Drawing Title											
View Location Map (C)											
Scale:	Drawing Numbe	r Project	Originator	Discipline	Location	Type	Role	Numb	oer	Phase	
	Drawing Hambo	MAY	MDC	LAN	ROUT	DR	U	15504		D	
N/A											
	Date:	Job No:	Status:				Rev:	.			









						Client			
/01	21 June 2022	Planning issue	KM	BP					
REV	DATE	DESCRIPTION	PRODUCED BY	REVIEWED BY	APPROVED BY				
© Irish Rail (2021). This drawing is confidential and the copyright in it is owned by Irish Rail. This drawing must not be either loaned,									

© Irish Rail (2021). This drawing is confidential and the copyright in it is owned by Irish Rail. This drawing must not be eit copied or otherwise reproduced in whole or in part or used for any purpose without the prior permission of Irish Rail. © Ordenance Survey No. 2021/EDS, Markin Labra or GIS Lidar Data). All CIS. data used for plans are printed under "Copyright Ordena Survey No. 2039721 (OSI Aerial Data or CISI Lidar Data). & Survey No. 2021/IOSI, MMA, 180 (CISI Vector Data). All elevations are in mettes and related to CISI Geold Model (CISIMIZ) Malin Head as defined by siding Project Cond. All Co-ordinates are in Irish Transverse Mercator Grid (ITM) as defined by OSI active GPS station Tallaght College (TIL





IDOM









Drawing Title										
View Location Map (D)										
Scale:	Drawing Numbe	r Project	Originator	Discipline	Location	Type	Role	Numb	er	Phase
N/A	, and the second	MAY	MDC	LAN	ROUT	DR	U	15505		D
N/A	Date: June 2022	Job No: P/101086	Status:	F1 - Approve	ed & Accepte	d	Rev: V0	11	Sheet	: 5 of 104







IDOM







Drawing Title										
View Location Map (E)										
Scale:	Drawing Numbe	r Project	Originator	Discipline	Location	Type	Role	Numl	ber	Phase
N/A	J	MAY	MDC	LAN	ROUT	DR	U	15506	ô	D
IN/A	Date: June 2022	Job No: P/101086	Status:		ed & Accepte	d	Rev:		Sheet	: 6 of 104